

## 2016 CRCOG GROUND CONTROL PROJECT

**CR116** 

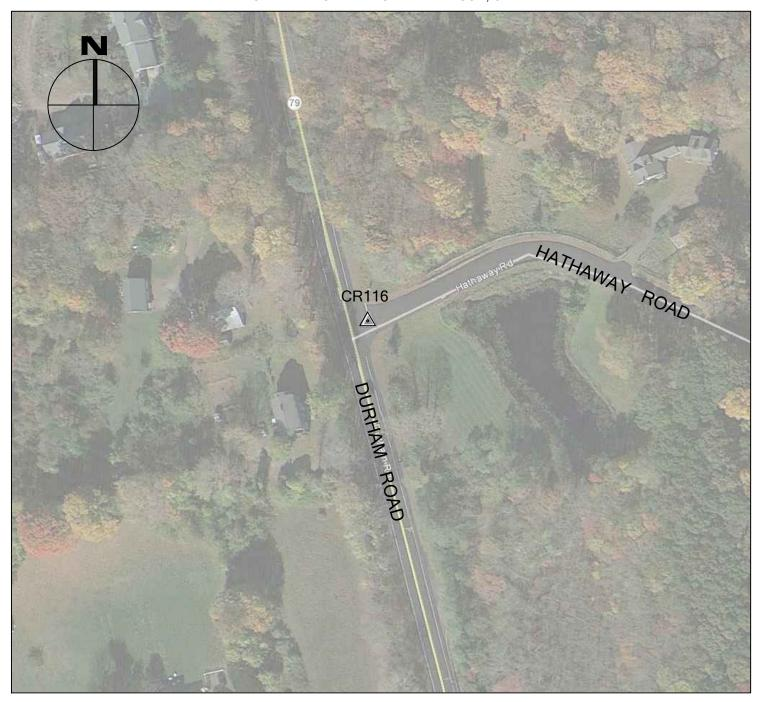
MADISON, CT

NORTHING (Y) 698,602.571 EASTING (X) 1,029,835.951 ELEVATION 371.40 BY BTM

JOB NO. <u>16-100</u>

DATE MAY 2, 2016

CR116 IS THE SOUTHWEST CORNER OF A PAINTED STOP BAR AT THE INTERSECTION OF HATHAWAY ROAD AND DURHAM ROAD IN MADISON, CT.





## 2016 CRCOG GROUND CONTROL PROJECT

CR179

WALLINGFORD, CT

NORTHING (Y) 740,440.503

EASTING (X) 983,563.077

ELEVATION 84.24

<sub>BY</sub> <u>BTM</u>

JOB NO. <u>16-100</u>

DATE APRIL 26, 2016

CR179 IS THE SOUTHEAST CORNER OF HASHED NO PARKING AREA IN PARKING LOT AT 1033 NORTH COLONY ROAD IN WALLINGFORD, CT.





## 2016 CRCOG GROUND CONTROL PROJECT

CR181

JOB NO. <u>16-100</u>

BTM

DATE \_\_APRIL 26, 2016

#### CHESHIRE, CT

NORTHING (Y) 727,277.186

EASTING (X) 956,637.229

ELEVATION 143.63

CR181 IS THE SOUTHWEST CORNER OF INLET TO CATCH BASIN AT THE INTERSECTION OF MOUNT SANFORD ROAD AND SOUTH MAIN STREET IN CHESHIRE, CT.





**CR199** 

MADISON, CT

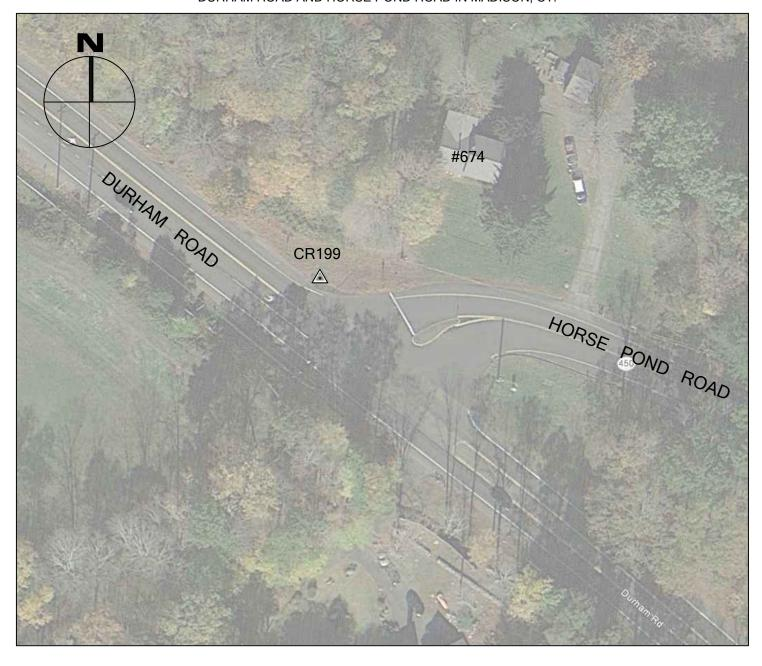
NORTHING (Y) 678,299.696

EASTING (X) 1,037,946.398

ELEVATION 122.19

BY BTM				
JOB NO. <u>16-100</u>				
DATE MAY 2, 2016				

CR199 IS THE WESTERLY MOST CORNER OF AN INLET TO A CATCH BASIN AT THE INTERSECTION OF DURHAM ROAD AND HORSE POND ROAD IN MADISON, CT.





CR219

MADISON, CT

NORTHING (Y) 651,709.038 EASTING (X) 1,056,872.848 ELEVATION 6.46

BY	BTM			
JOB NO. <u>16-100</u>				
DATE	MAY 2, 2016			

CR219 IS THE END OF THE PAINTED CENTERLINE LOCATED AT THE END OF THE ACCESS ROAD AT HAMMONASSET BEACH STATE PARK IN MADISON, CT.





## **2016 CRCOG GROUND CONTROL PROJECT**

CR252-VA

JOB	NO	16-100	


DATE MAY 5, 2016

BTM

BETHANY, CT

NORTHING (Y) 718,423.185

933,025.007 EASTING (X) 639.15 **ELEVATION** 





CR253-VA

JOB NO. <u>16-100</u>

BTM

DATE \_\_APRIL 26, 2016

#### WALLINGFORD, CT

NORTHING (Y) 723,917.628

EASTING (X) 984,893.923

ELEVATION 204.01

CR253-VA IS A POINT ON THE PUTTING GREEN OPPOSITE OF #790 CENTER STREET IN WALLINGFORD, CT.





CR300-VA

MADISON, CT

NORTHING (Y) 666,659.414 1,030,672.584 EASTING (X) 24.76 **ELEVATION** 

BTM

JOB NO. <u>16-100</u>

DATE MAY 2, 2016

CR300-VA IS A POINT IN HIGH VEGETATION AT THE INTERSECTION OF GREEN HILL ROAD AND WILDWOOD AVENUE IN MADISON, CT.

