

LiDAR Quality Assessment Report

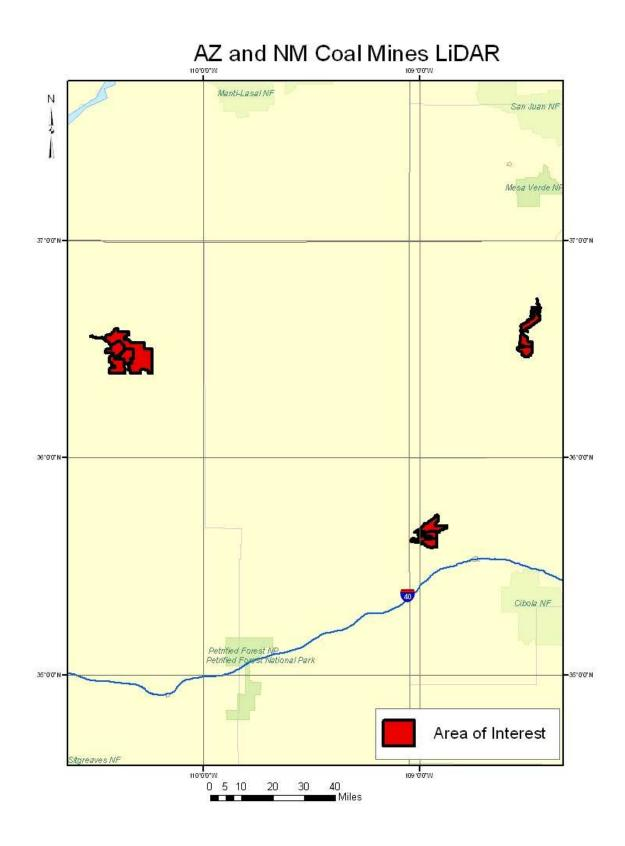
The USGS National Geospatial Technical Operations Center, Data Operations Branch is responsible for conducting reviews of all Light Detection and Ranging (LiDAR) point-cloud data and derived products delivered by a data supplier before it is approved for inclusion in the National Elevation Dataset and the Center for LiDAR Information Coordination and Knowledge. The USGS recognizes the complexity of LiDAR collection and processing performed by the data suppliers and has developed this Quality Assessment (QA) procedure to accommodate USGS collection and processing specifications with flexibility. The goal of this process is to assure LiDAR data are of sufficient quality for database population and scientific analysis. Concerns regarding the assessment of these data should be directed to the Chief, Data Operations Branch, 1400 Independence Road, Rolla, Missouri 65401 or NGTOCoperations@usgs.gov.

Materials Received: 4/2/2013	Project Type: GPSC
	Project Description:
Project ID:	High resolution LiDAR data set of
AZ-NM_CoalMines_2012	approximately 191 square miles in Arizona and
	New Mexico.
Project Alias(es):	
AZ and NM Coal Mines LiDAR	Year of Collection:
	October 26 , 2012 and October 27, 2012

Lot 1 of 1 lots.

Project Extent:

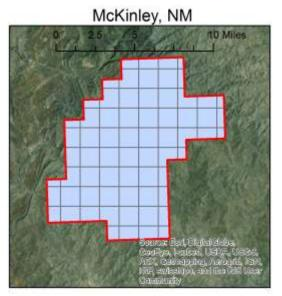
✓ Project Extent image?

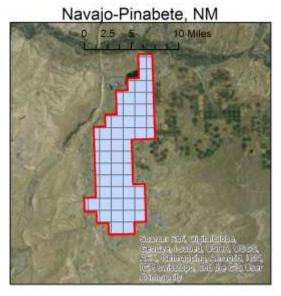


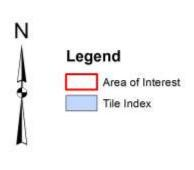
Project Tiling Scheme:

▼ Project Tiling Scheme image?









Contractor:	Applicable Specification:		
Woolpert, Inc.	V13		
Licensing Restrictions:			
_			
☐ Third Party Performed QA?			
Project Points of Contact:			

POC Name	Туре	Primary Phone	E-Mail
Mike Duncan	СРТ	573-308-3799	jduncan@usgs.gov

Project Deliverables

All project deliverables must be supplied according to collection and processing specifications. The USGS will postpone the QA process when any of the required deliverables are missing. When deliverables are missing, the Contracting Officer Technical Representative (COTR) will be contacted by the Elevation/Orthoimagery Section supervisor and informed of the problem. Processing will resume after the COTR has coordinated the deposition of remaining deliverables.

V	Col	lection	Report
	COI	iection.	IZEDOI C

- Survey Report
- Processing Report
- QA/QC Report
- Control and Calibration Points

Proj	ect	Sha	nefile	/Geor	database	
ינט ויד	ect	Sila	perne,	/ Geor	uatabast	Ξ

- ✓ Project Tiling Scheme Shapefile/Gdb
- ▼ Control Point Shapefile/Gdb
- ☑ Breakline Shapefile/Gdb
- ✓ Project XML Metadata

Multi-File Deliverables

File Type	Quantity
✓ Swath LAS Files ✓ Required? ☐ XML Metadata?	72
✓ Intensity Image Files ✓ Required?	286
☑ Tiled LAS Files ☑ Required? ☑ XML Metadata?	286
☑ Breakline Files ☑ Required? ☑ XML Metadata?	3
☑ Bare-Earth DEM Files ☑ Required? ☑ XML Metadata?	286

Additional Deliverables

Errors, Anomalies, Other Issues to document? O Yes O No.

None.

Project Geographic Information

Areal Extent:	
191	
Sq Mi Grid Size:	
aria Size:	
1	

meters
Tile Size:
2000
meters
Nominal Pulse Spacing:

1
meters
Vertical Datum: NAVD88 meters
Horizontal Datum: NAD83 meters

Project Projection/Coordinate Reference System: NAD_1983_UTM_Zone_12N meters.

This Projection Coordinate Reference System is consistent across the following deliverables:

✓ Project Shapefile/Geodatabase

✓ Project Tiling Scheme Shapefile/Gdb

✓ Project XML Metadata File

✓ Swath LAS XML Metadata File

▼ Classified LAS XML Metadata File

☑ Breaklines XML Metadata File

■ Bare-Earth DEM XML Metadata File

✓ Swath LAS Files

✓ Classified LAS Files

☑ Breaklines Files

▼ Bare-Earth DEM Files

Review Cycle

This section documents who performed the QA Review on a project as well as when QA reviews were started, actions passed, received, and completed.

A. Lowe	4/8/2013	
Action Issue Des to Contractor Date	scription	Return Date
Review Complete: 4/11/2013		

Metadata Review

Provided metadata files have been parsed using 'mp' metadata parser. Any errors generated by the parser are documented below for reference and/or corrective action.

The Project XML Metadata file parsed withouterrors.

The Classified LAS XML Metadata file parsed withouterrors.

The Breakline XML Metadata file parsed withouterrors.

The Bare-Earth DEM XML Metadata file parsed withouterrors.

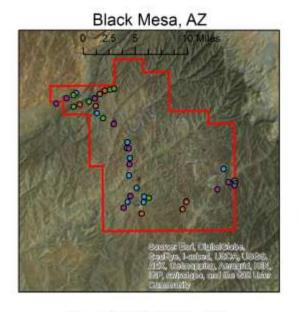
Project QA/QC Report Review

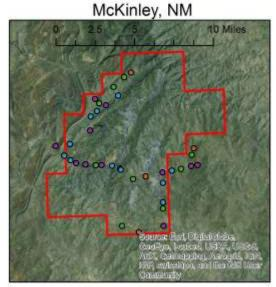
ASPRS recommends that checkpoint surveys be used to verify the vertical accuracy of LiDAR data sets. Checkpoints are to be collected by an independent survey firm licensed in the particular state(s) where the project is located. While subjective, checkpoints should be well distributed throughout the dataset. National Standards for Spatial Data Accuracy (NSSDA) guidance states that checkpoints may be distributed more densely in the vicinity of important features and more sparsely in areas that are of little or no interest. Checkpoints should be distributed so that points are spaced at intervals of at least ten percent of the diagonal distance across the dataset and at least twenty percent of the points are located in each quadrant of the dataset.

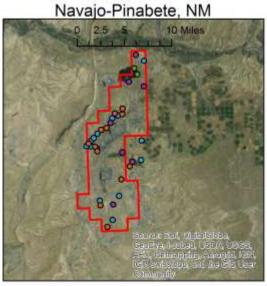
NSSDA and ASPRS require that a minimum of twenty checkpoints (thirty is preferred) are collected for each major land cover category represented in the LiDAR data. Checkpoints should be selected on flat terrain, or on uniformly sloping terrain in all directions from each checkpoint. They should not be selected near severe breaks in slope, such as bridge abutments, edges of roads, or near river bluffs. Checkpoints are an important component of the USGS QA process. There is the presumption that the checkpoint surveys are error free and the discrepancies are attributable to the LiDAR dataset supplied.


For this dataset, USGS checked the spatial distribution of checkpoints with an emphasis on the bare-earth (open terrain) points; the number of points per class; the methodology used to collect these points; and the relationship between the data supplier and checkpoint collector. When independent control data are available, USGS has incorporated this into the analysis.

Checkpoint Shapefile or Geodatabase:
Checkpoint Distribution Image?









The following land cover classes are represented in this dataset (uncheck any that do not apply):

- ✓ Bare Earth
- ▼ Tall Weeds and Crops
- ▼ Brush Lands and Low Trees
- ▼ Forested Areas Fully Covered by Trees
- ☐ Urban Areas with Dense Man-Made Structures

There are a minimum of 20 checkpoints for each land cover class represented. Points within each class are uniformly distributed throughout the dataset. USGS <u>was</u>able to locate independent checkpoints for this analysis. USGS <u>accepts</u>the quality of the checkpoint data for these LiDAR datasets.

Errors, Anomalies, Other Issues to document? O Yes O No

None.

Accuracy values are reported in terms of Fundamental Vertical Accuracy (FVA), Supplemental Vertical Accuracy(s) (SVA), and Consolidated Vertical Accuracy (CVA).

Accuracy values are reported in: centimeters

Required FVA Value is 24.5 centimeters or less.

Target SVA Value is 36.3 centimeters or less.

Required CVA Value is 36.3 centimeters or less.

The reported FVA of the LAS Swath data is 10.5 centimeters.

The reported FVA of the Bare-Earth DEM data is 10.4 centimeters. SVA are required for each land cover type present in the data set with the exception of bare-earth. SVA is calculated and reported as a 95th Percentile Error.

Land Cover Type	SVA Value	Units
Tall Weeds and Crops	09.0	centimeters
Brush Lands and Low Trees	23.0	centimeters
Forested Areas Fully Covered by Trees	13.2	centimeters
Urban Areas with Dense Man-Made Structu		N/A

The reported CVA of this data set is: 14.8 centimeters.

LAS Swath File Review

LAS swath files or raw unclassified LiDAR data are reviewed to assess the quality control used by the data supplier during collection. Furthermore, LAS swath data are checked for positional accuracy. The data supplier should have calculated the Fundamental Vertical Accuracy using ground control checkpoints measured in clear open terrain. The following was determined for LAS swath data for this project:

LAS Version

• LAS 1.2

• LAS 1.3

• LAS 1.4

Swath File Characteristics
✓ Separate folder for LAS swath files
☑ Each swath files <= 2GB
$\ \square$ *If specified, *.wdp files for full waveform have been provided
The reported FVA of the LAS swath data is 10.5 centimeters.
Based on this review, the USGS <u>accepts</u> the LAS swath file data.
Errors, Anomalies, Other Issues to document?
□ Image?
Swath FVA was calculated at NGTOC as 9.6 centimeters at the 95% Confidence Interval.

LAS Tile File Review

Classified LAS tile files are used to build digital terrain models using the points classified as ground. Therefore, it is important that the classified LAS are of sufficient quality to ensure that the derivative product accurately represents the landscape that was measured. The following was determined for classified LAS files for this project:

Classified LAS Tile File Characteristics

- ☑ Separate folder for Classified LAS tile files
- ☑ Classified LAS tile files conform to Project Tiling Scheme
- Quantity of Classified LAS tile files conforms to Project Tiling Scheme
- ☑ Classified LAS tile files do not overlap
- ☑ Classified LAS tile files are uniform in size
- ☑ Classified LAS tile files have no points classified as '12'

Point classifications	are limite	d to the	e standard values listed belov	<i>i</i> :

Code	Description	
1	Processed, but unclassified	
2	Bare-earth ground	
7	Noise (low or high, manually identified, if needed)	
9	Water	
10	Ignored ground (breakline proximity)	
11	Withheld (if the "Withheld" bit is not implemented in processing software)	

■ Buy up?

Additional classifications in this data set.

- ☐ 3 Tall weeds and crops (low vegetation)
- ☐ 4 Brush lands and low trees (medium vegetation)
- ☐ 5 Forested areas fully covered by trees
- ☐ 6 Urban area with dense man-made structures

~	8	Е	Model Keypoint
~	17		Default Overlap
~	18	-	Ground Overlap

Based on this review, the USGS $\underline{accepts}$ the classified LAS tile file data.

Errors, Anomalies, Other Issues to document? O Yes O No

None.

Breakline File Review

Breaklines are vector feature classes that are used to hydro-flatten the bare earth Digital Elevation Models.

Breakline File Characteristics

- Separate folder for breakline files
- ✓ All breaklines captured as PolylineZ or PolygonZ features
- No missing or misplaced breaklines

Based on this review, the USGS <u>accepts</u> the breakline files.

Errors,	Anomalies,	Other	Issues	to	document?	O Yes	No
None.							

Bare-Earth DEM Tile File Review

The derived bare-earth DEM file receives a review of the vertical accuracies provided by the data supplier, vertical accuracies calculated by USGS using supplied and independent checkpoints, and a manual check of the appearance of the DEM layer.

Bare-Earth DEM files provided in the following format: Erdas Imagine *.img

Bare-Earth DEM Tile File Characteristics

- ☑ Separate folder for bare-earth DEM files
- ☑ DEM files conform to Project Tiling Scheme
- Quantity of DEM files conforms to Project Tiling Scheme
- ☑ DEM files do not overlap
- ☑ DEM files are uniform in size
- ✓ DEM files properly edge match
- ☑ Independent check points are well distributed

All accuracy values reported in centimeters		
---	--	--

Reported Accuracies

Land Cover Category	# of Points	Fundamental Vertical Accuracy @95% Confidence Interval (Accuracy _z) Required FVA = 24.5 or less.	Supplemental Vertical Accuracy @95th Percentile Error Target SVA = 36.3 or less.	Consolidated Vertical Accuracy @95th Percentile Error Required CVA = 36.3 or less.	
Open Terrain		10.4			
Tall Weeds and Crops			9.0		
Brush Lands and Low Trees			23.0		
Forested Areas Fully Covered by Trees			13.2		
Urban Areas with Dense Man-Made Structures					
Consolidated				1	

0 14.8

✓ QA performed Accuracy Calculations?

Calculated Accuracies

Land Cover Category	# of Points	Fundamental Vertical Accuracy @95% Confidence Interval (Accuracy _z) Required FVA = 24.5 or less.	Supplemental Vertical Accuracy @95th Percentile Error Target SVA = 36.3 or less.	Consolidated Vertical Accuracy @95th Percentile Error Required CVA = 36.3 or less.
Open Terrain	25	09.60		
Tall Weeds and Crops	42		08.18	
Brush Lands and Low Trees	30		15.41	
Forested Areas Fully Covered by Trees	26		11.50	
Urban Areas with Dense Man-Made Structures				
Consolidated	123			11.77

Based on this review, the USGS $\underline{\text{recommends}}$ the bare-earth DEM files for inclusion in the 1/3 Arc-Second National Elevation Dataset.

Based on this review, the USGS <u>accepts</u> the bare-earth DEM files.

Bare-Earth DEM Anomalies, Errors, Other Issues

Errors, Anomalies, Other Issues to document? O Yes O No

None.

Internal Note:			

Based on this review, the deliverables provided $\underline{\mathsf{meet}}$ the Task Order requirements.

This is the end of the report.

QA Form V1.4 120CT11.xsn